

Swaziland Government Gazette Extraordinary

VOL. XXXIX]

MBABANE, Friday, JUNE 29th., 2001

[No. 719

CONTENTS

No.	P	age
	PART C-LEGAL NOTICES	
101.	Declaration of Municipality of Siteki Notice, 2001	S
102.	Declaration of Municipality of Pigg's Peak Notice, 2001	S
103.	Declaration of Municipality of Nhlangano Notice, 2001	S

PUBLISHED BY AUTHORITY

LEGAL NOTICE NO. 101 OF 2001

THE URBAN GOVERNMENT ACT, 1969 (Act No. 8 of 1969)

DECLARATION OF MUNICIPALITY OF SITEKI NOTICE, 2001 (Under Section 4 of the Act)

In exercise of the powers conferred by Section 4 of the Urban Government Act, 1969, the Minister for Housing and Urban Development hereby issues the following Notice.

Citation and Commencement

1. This Notice may be cited as Declaration of Municipality of Siteki Notice, 2001 and shall be deemed to have come into force on the 1st January 1993.

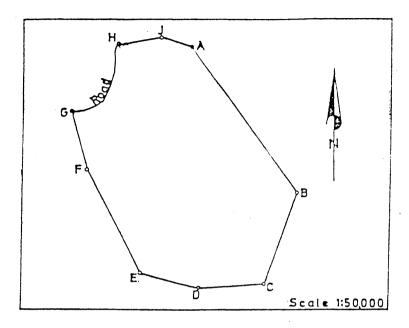
Declaration of Municipality

2. The Area set out in the attached schedule to this Notice is declared a Municipality under the name Municipality of Siteki.

M. C. DLAMINI Principal Secretary

SCHEDULE

SITEKI



The figure A, B, C, D, E, F, G, centre line of road, H, J, A, represents the Urban Area of Siteki, in extent 788,6409 hectares, situated in the district of Lubombo.

CO - ORDINATES Lo. 31°

Y	X
A — 94785,53	2925262,70
B — 96261,31	2927339,06
C - 95788,86	2928733,48
D - 94825,17	2928801,60
E - 94030,49	2928589,39
F - 93294,75	2927076,75
G - 93089,97	2926199,44
H - 93713,37	2925220,24
J 94343,68	2925085,12

LEGAL NOTICE NO. 102 OF 2001

URBAN GOVERNMENT ACT, 1969 (Act No. 8 of 1969)

DECLARATION OF MUNICIPALITY OF PIGG'S PEAK NOTICE, 2001 (Under Section 4 of the Act)

In exercise of the powers conferred by Section 4 of the Urban Government Act, 1969, the Minister for Housing and Urban Development hereby issues the following Notice.

Citation and Commencement

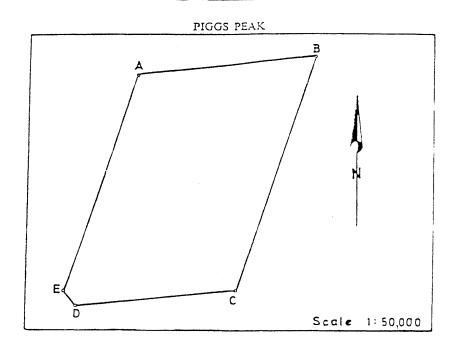
1. This Notice may be cited as Declaration of Municipality of Pigg's Peak Notice, 2001 and shall be deemed to have come into force on the 1st January 1993.

Declaration of Municipality

2. The Area set out in the attached schedule to this Notice is declared a Municipality under the name Municipality of Pigg's Peak.

M. C. DLAMINI Principal Secretary





The figure A, B, C, D, E, A, represents the Urban Area of Piggs Peak, in extent 856,5320 hectares, situated in the district of Hhohho.

CO - ORDINATES Lo. 31°

Y	X
A — 24810,29	2870941,84
B — 27392,40	2870691,34
C - 26261,57	2874126,63
D - 23891,17	2874357,62
E - 23743,54	2874190,54

LEGAL NOTICE NO. 103 OF 2001

THE URBAN GOVERNMENT ACT, 1969 (Act No. 8 of 1969)

DECLARATION OF MUNICIPALITY OF NHLANGANO NOTICE, 2001 (Under Section 4 of the Act)

In exercise of the powers conferred by Section 4 of the Urban Government Act, 1969, the Minister for Housing and Urban Development hereby issues the following Notice.

Citation and Commencement

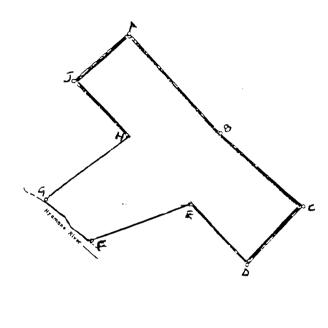
1. This Notice may be cited as Declaration of Municipality of Nhlangano Notice, 2001 and shall be deemed to have come into force on the 1st January 1993.

Declaration of Municipality

2. The area set out in the attached schedule to this Notice is declared a Municipality under the name Municipality of Nhlangano.

M. C. DLAMINI Principal Secretary

SCHEDULE SCALE 1:50 000



NHLANGANO

The figure A,B,C,D,E,F,G,H,J, represents the Urban Area of Nhlangano situated in the district of Shiselweni.

	CO-ORDINATES	Lo. 31
	Y	X
Α	-18417,06	2997267,94
В	-19876,95	2998914,31
С	-21556,94	3000502,57
D	-20520,70	3001550,84
E	-19468,34	3000433,12
F	-17638,76	3001069,01
G	-16822,31	3000375,18
Η	-18332,85	2999227,83
J	-17375,26	2998191,27

The Government Printer, Mbabane